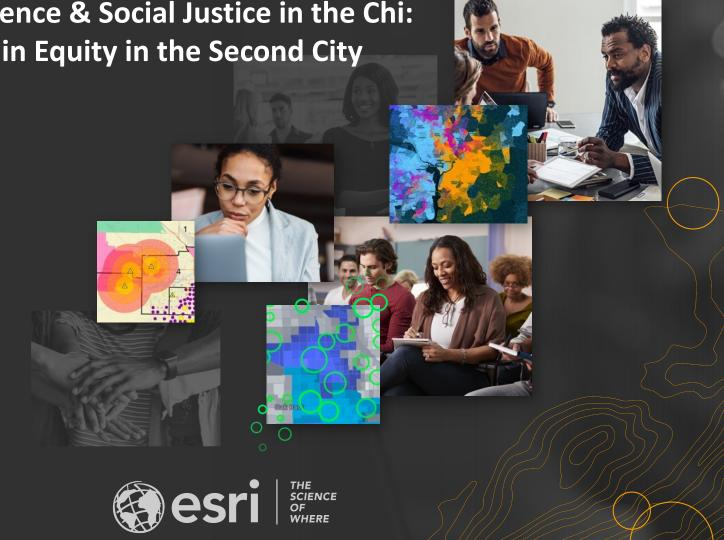
**Location Intelligence & Social Justice in the Chi:** GIS and its Role in Equity in the Second City

Yolanda Richards ESRI, Local Government City of Chicago (she, her, hers)





# Overview of Topics to Address

- Who I Am
- Who is ESRI
- **ESRI** Resources: Racial Equity
- Racial Equity, COVID19, Civil Unrest, & George Floyd
- City of Neighborhoods: Racial Divide in Chicago
- Esri Solutions: Racial Equity & Beyond
- Chicago Examples Utilizing Solutions from a Racial Equity Lens

## Chicago Local Government Account Team & Support



Frank Baxter Regional Manager, Midwest Region



Yolanda Richards Account Manager



**Anna Ross** Solutions Engineer



Ryan Sellman Solutions Engineer, Strategy Lead




Clinton Johnson Solution Architect & Racial Equity Lead



Keith Nightlinger Regional Services







Aisha Jenkins Project Manager



Jacqueline Scott **Account Manager** 



Sheree Baugh Marketing Program



Margot Bordne **Account Manager** 



Piyali Kundu Solutions Engineer



Monika Blackmon Training Consultant

## **ESRI Industries Served**

Architecture, Engineering,

and Construction

Banking

Education

Government

Health and Human Services

Insurance

Manufacturing

Natural Resources

Petroleum and Pipeline

Public Safety

Real Estate

Retail

State and Local

Government

Sustainable Development

Transportation

Utilities

All industries





# **ESRI** Footprint in Chicago

### Planning & Development

Chicago Transit Authority Aviation



Park District

Current

Police

Mayor's Office

**Cultural Affairs and Special Events** 

**Chicago Metropolitan Agency for Planning** 

**Inspector General** 

Mayor's Office

**Public Health** 

**Housing Authority** 

**World Business Chicago** 

**Chicago State University** 

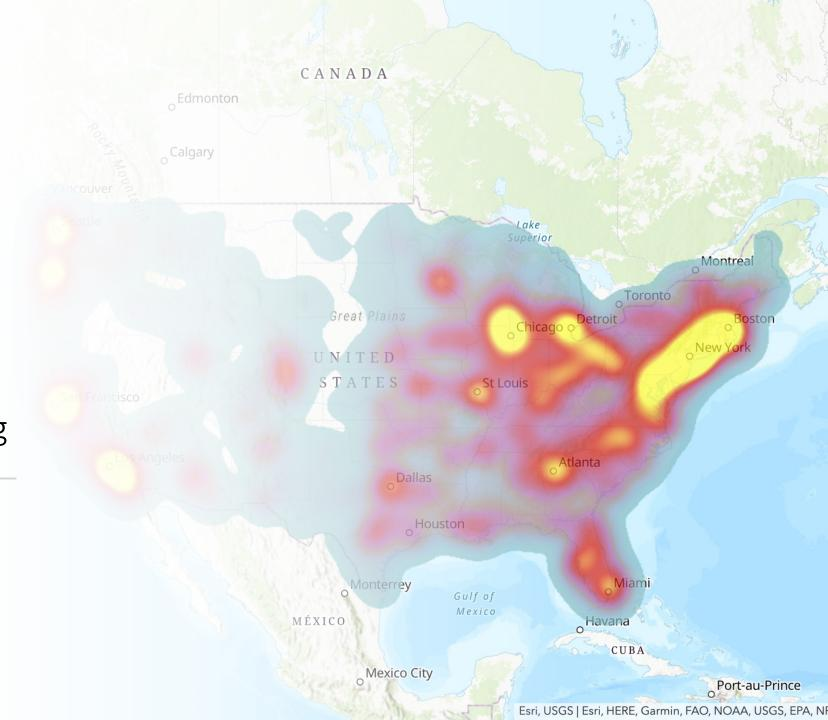
**Chicago Public Schools** 



# Racial Disparities in Covid-19



# Black Lives Matter Protests in the US After George Floyd's Killing



### **Extra-judicial Killings of Black Americans**





# #WeAreDoneDying

# Why I Do this Work....



### **Community Outcome Streams**

# Community Assets & Conditions

Direct results of upstream systems that provide advantages or create disadvantages for individuals, families, and communities







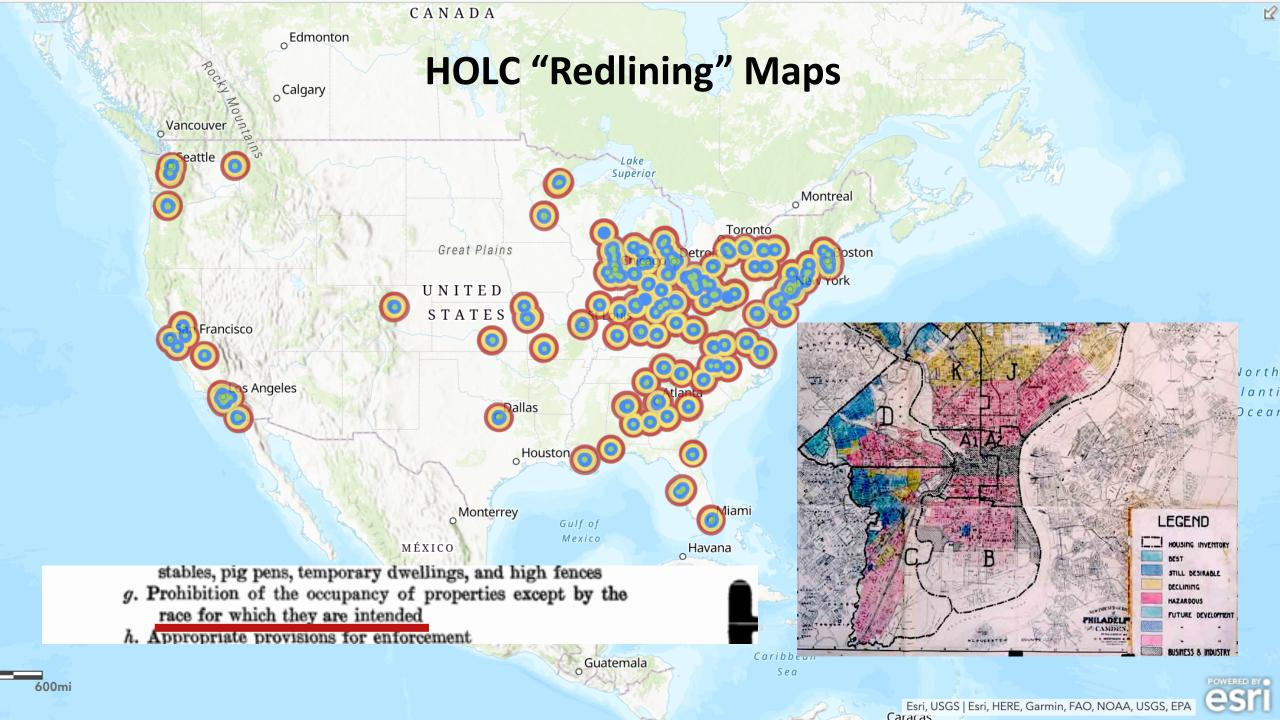
Housing quality, quality of schools, employment rates, wages & earnings

Availability of insurance, quality of healthcare, pay gaps

Food security, parks & recreation safety & access, air quality

Community economic development, proportionality of justice systems

Many other conditions across a wide range community concerns













# The Flint Water Crisis

6 years ago Flint, MI officials sought to reduce the \$25M deficit plaguing the city, the proposed measure cost the people of Flint much more

By Kelly O'Donnell August 16, 2020

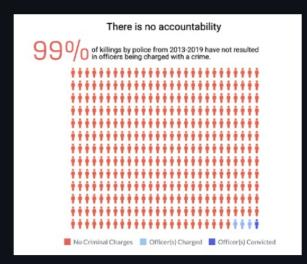


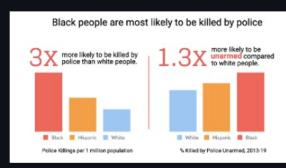






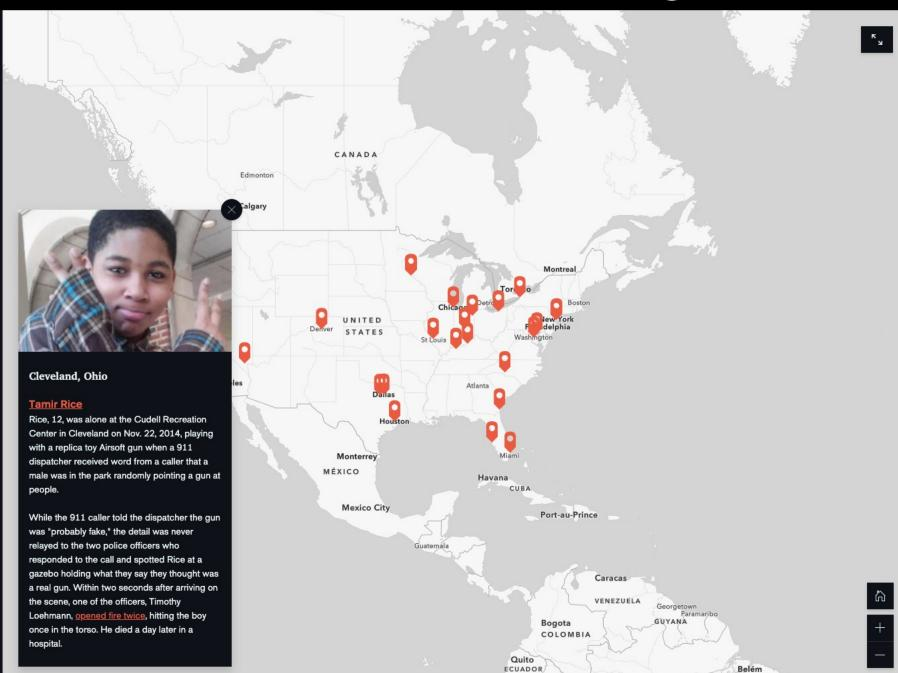


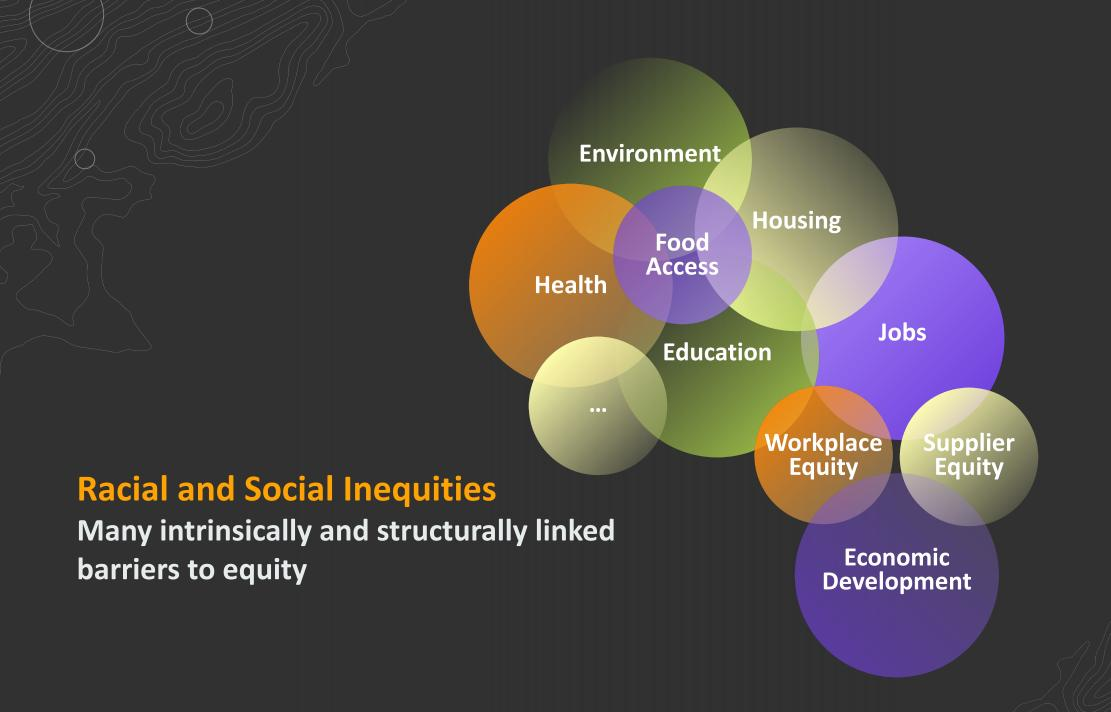




Source: Mapping Police Violence

"Police unions are one of the most significant roadblocks to change as demands for reform have mounted in the aftermath of police violence in Ferguson, Baltimore and Minneapolis." - NY Times





# The "Chi"

**City of Neighborhoods (for Better or Worse)** 

**Economic Powerhouse** 

**Diverse Economy** 

**Top Talent** 

**Transportation Hub** 













## The Case of Englewood

- Historically, vibrant neighborhood
- During the 50s/60s, thriving commercial district (retail center)
- Once a stable middle class area
- Policy/Integration that exacerbated segregation
- Now, one of the poorest neighborhoods in Chicago; also one of Chicago's more vibrant neighborhoods in terms of activism, perseverance, and potential



# Laquan McDonald







## Chicago Race Riots (University of Chicago Online Map)

It's quite possible that the 1919 race riots actually formed Chicago's neighborhoods. "... We are dedicated to working with our users to leverage the true power of geographic and holistic thinking as a framework for understanding to create solutions that ultimately help bring an end to these longstanding injustices."

– Jack Dangermond

## GIS as a Racial Equity Framework

### Racial Equity Workflow

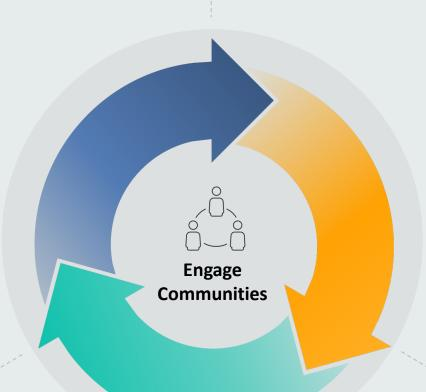
 Assess racial and social inequities and drive change for more equitable outcomes

Map and Analyze Inequities

Decisions & Practices

Community
Assets &
Conditions

**Outcomes** 








## **Unhealthy** Community Outcome Streams

Decisions & Practices	Community Assets & Conditions	Outcomes
Structural Racism or Discrimination	Housing quality, quality of schools, employment	Entrepreneurship
	rates, wages & earnings	Academic Performance
Class or Gender Bias	Community economic development, availability of insurance, quality of healthcare, pay gaps	Diabetes Management
	insurance, quanty of ficultificare, pay gaps	COVID-19 Hospitalizations & Deaths
Lack of Access to Resources & Power	Food security, parks & recreation safety & access, air quality	Asthma Management
	Proportionality of justice systems	Mental Illness Management
		Fatal Police Encounters
Intergenerational Inequities	Many other conditions across a wide range	Home Ownership
	Many other conditions across a wide range community concerns	Many other individual, family, and community results

## **Healthy** Community Outcome Streams

Decisions & Practices	Community Assets & Conditions	Outcomes
Antiracist Practices	Housing quality, quality of schools, employment rates, wages & earnings	Entrepreneurship  Academic Performance
Pro-equity Decisions	Availability of insurance, quality of healthcare, pay gaps	Diabetes Management
	Food security, parks & recreation safety & access, air	Birth Weight  Asthma Management
Equitable Distribution of Resources & Power	quality  Community economic development, proportionality	Mental Illness Management
Intergenerational Remediation & Healing	of justice systems	Employment Rates  Home Ownership
	Many other conditions across a wide range community concerns	Many other individual, family, and community results

## Racial Equity Workflow



# Map and Analyze Inequities



Apply a racial equity lens to reveal and understand inequities in experiences and outcomes within your community. Locate populations of concern, identify barriers to equality.

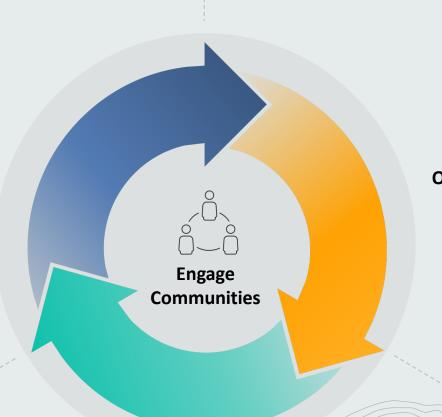
Communities

## GIS as a Racial Equity Framework

### Racial Equity Workflow

 Assess racial and social inequities and drive change for more equitable outcomes

Map and Analyze Inequities

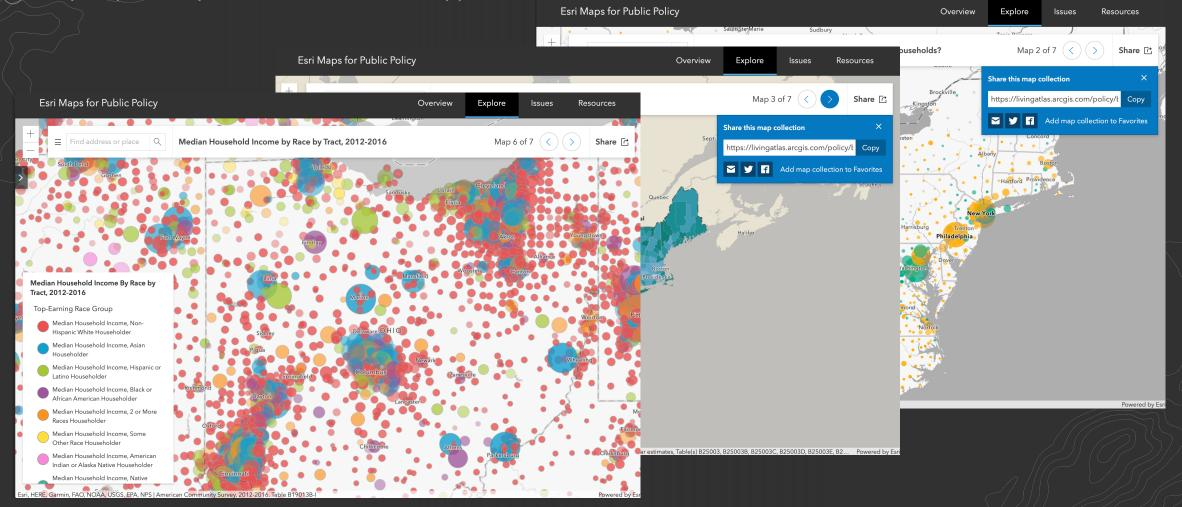






# NAACP Project: Living Atlas: Esri Maps for Public Policy

Policy maps clearly show where there are opportunities to intervene.





# Resources

#### Racial Equity GIS Hub

Visit the Racial Equity GIS Hub to find relevant data layers, user examples, training, solutions, and other resources to help in your work for racial equity.

Visit the racial equity hub oximes

#### Police Transparency solution

The Police Transparency solution can be used to share information and communicate engagement efforts that build trust with the general public and community stakeholders.

Go to the article  $\rightarrow$ 

# Racial Equity Community Outreach solution

Local governments can use this solution to communicate progress on racial equity initiatives to the general public and other stakeholders.

Explore the solution >

# Apply the racial equity workflow using ArcGIS

Discover how ArcGIS can play a significant role in helping organizations achieve racial equity by applying the racial equity workflow.

Go to the web course  $\rightarrow$ 

# City of Chicago: Office of Equity and Racial Justice "Together We Heal Initiative"



#### Together We Heal

Thank you for agreeing to share your healing event. Your participation in Together We Heal is helping Chicago move forward in its healing journey. Please complete the information below for each event and click submit. Once submitted, your event information will be published on the city's virtual platform. If you have any questions or need technical assistance, please contact: togetherwheal@CityToblicago.org

#### Organization Name\*

(If no organization, please enter your neighborhood and "resident"; for example "Austin Resident"

Contact	

(for internal use only)

#### Contact Person Email\*

(for internal use on

#### Contact person phone number

(for internal use only)

123

#### Event\*

Event Type (please select one)

Promoting Dialogue: conversations to build understanding and empathy (e.g. group discussion)



#### Chicago's Vision for Equity Survey

Now more than ever, Chicago needs to build a foundation for equity and healing. Feedback from the TWH Summit and the survey below will be used to create a shared equity definition, statement of principles, and help move Chicago forward in a year of healing.

Click below to see how Chicagoans from around the City responded to the survey.





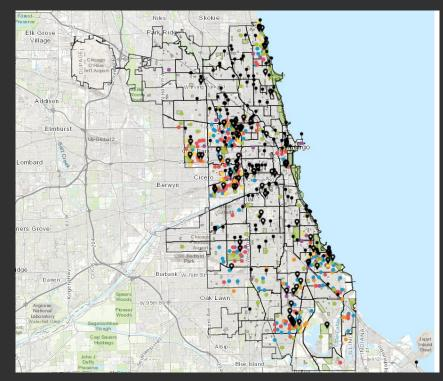


## Chicago Park District: Cultural Asset Mapping Project











C.A.M.P. is for community members and culture workers to better understand their resources, networks, and spaces for cultural production. C.A.M.P. aims to be a tool for cultural planning, collaboration, and activation at the neighborhood level.

Another important goal of this database effort is to provide a search tool for finding arts and community organizations, artists, businesses, schools, libraries, venues, parks, and other available resources for cultural projects.

Browse through data that has been

integrated to date.

#### EXPLORE

Discover ways to use and add information to this data for your own cultural projects.



#### IMAGINE Develop new ideas for cultural

infrastructure, and/or networks.

vibrant project collaborations.





























2020 C.A.M.P. Artist Cohort 13 arists worked across 9 different neighborhoods to convene communities and work with them to develop stories for the Cultural Asset. Map shown above. The arists, working ndividually and in pairs, will devise creative responses to these workshops, and the collected stories and date they produce for each cultural lub, throughout the Fall and Wirter of 2020.

#### Connect and create.








programming, events, partnerships,

PLAN Bring your community vision to life through creative experimentation and







# City of Chicago Department of Planning & Develop

# **INVEST South/West**



